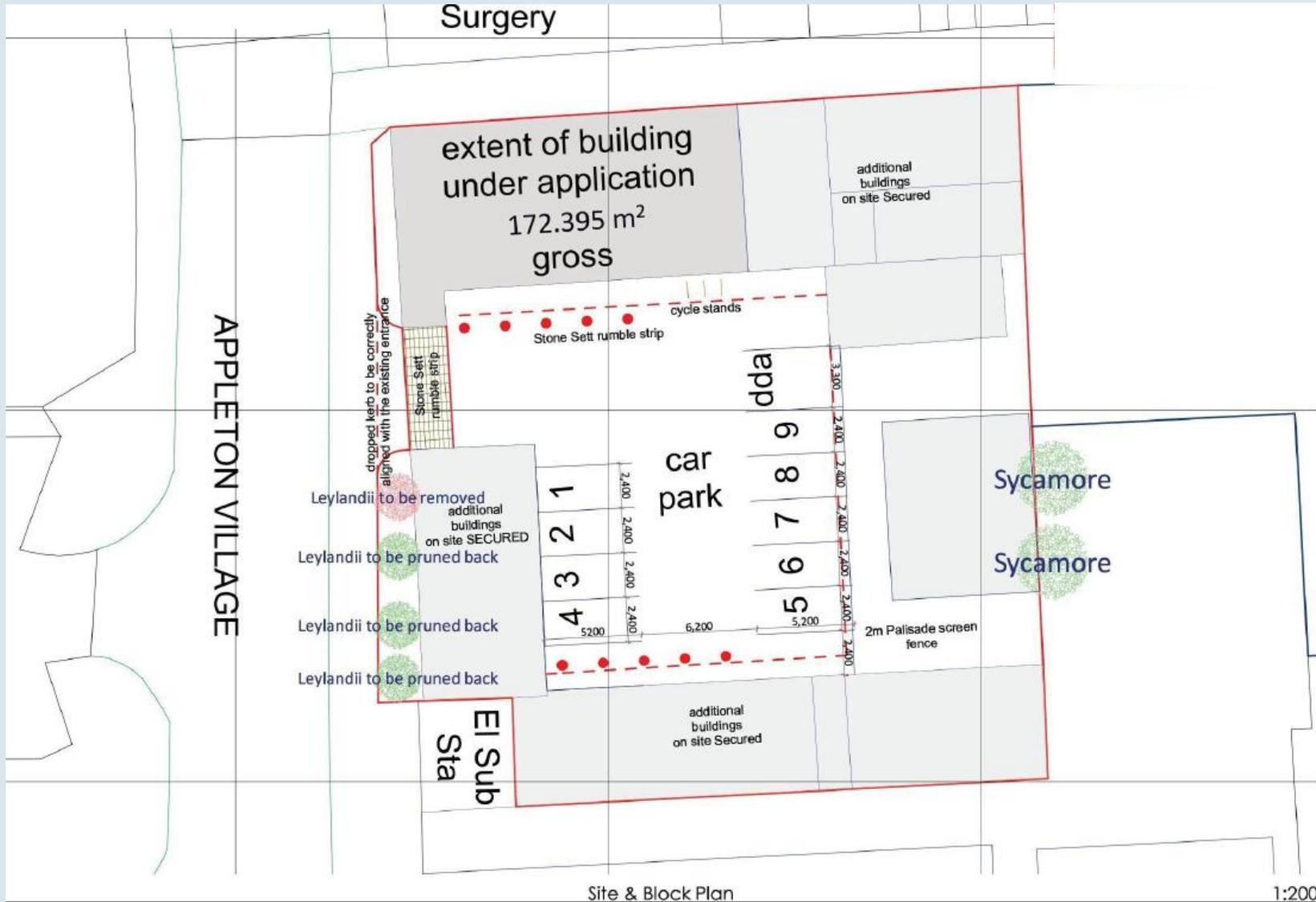


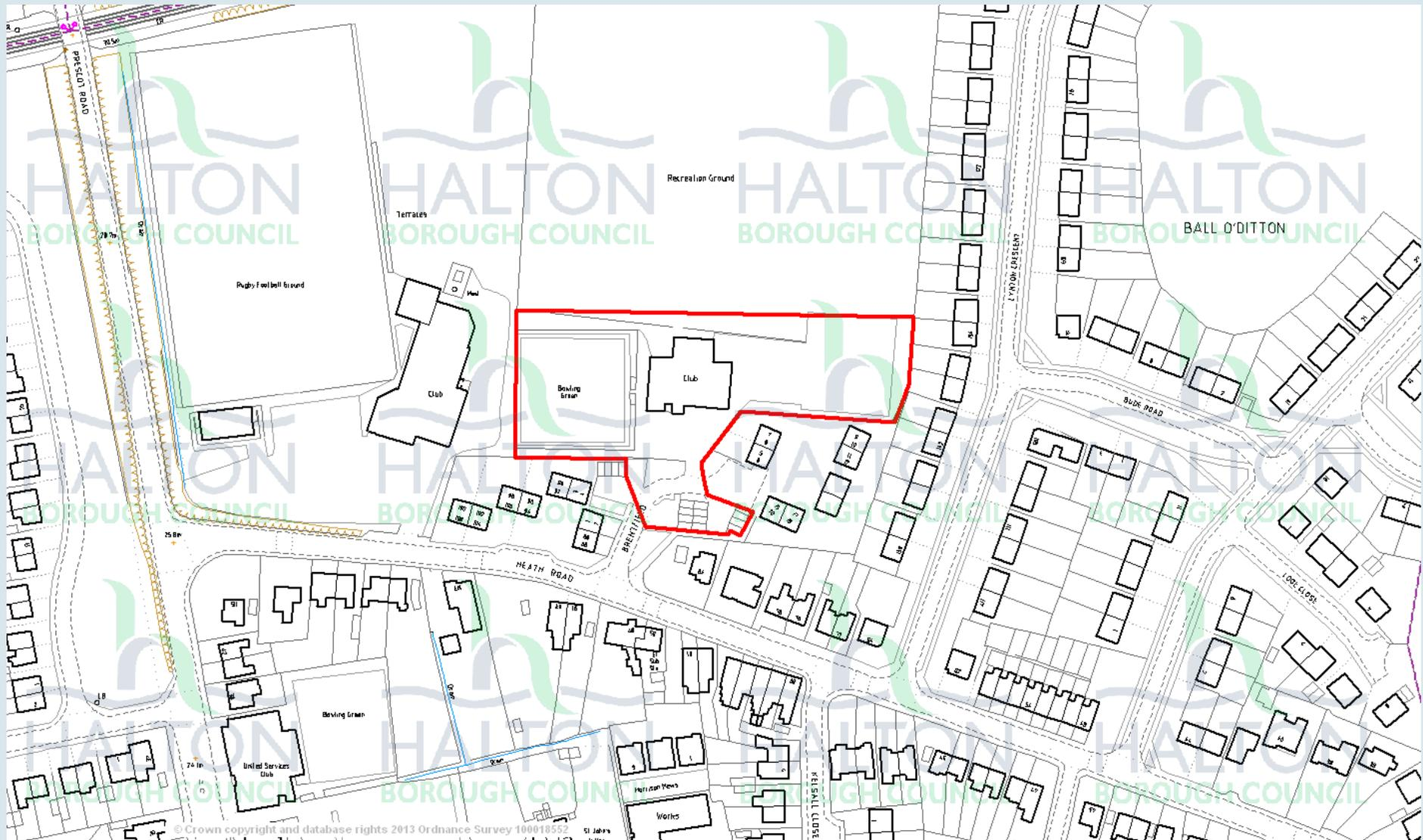
© Crown copyright and database rights 2013 Ordnance Survey 100018552







© Crown copyright and database rights 2013 Ordnance Survey 100018552



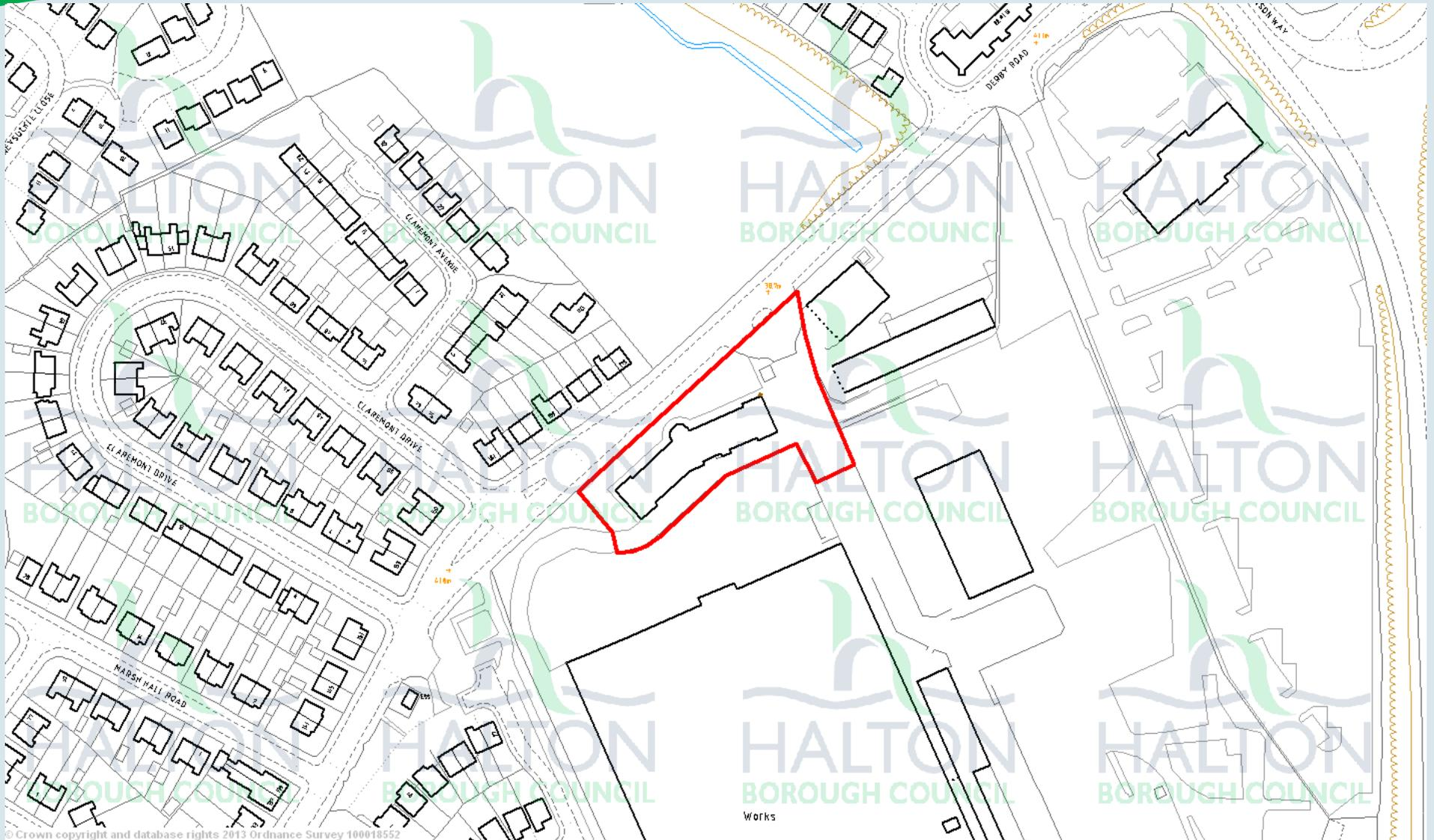




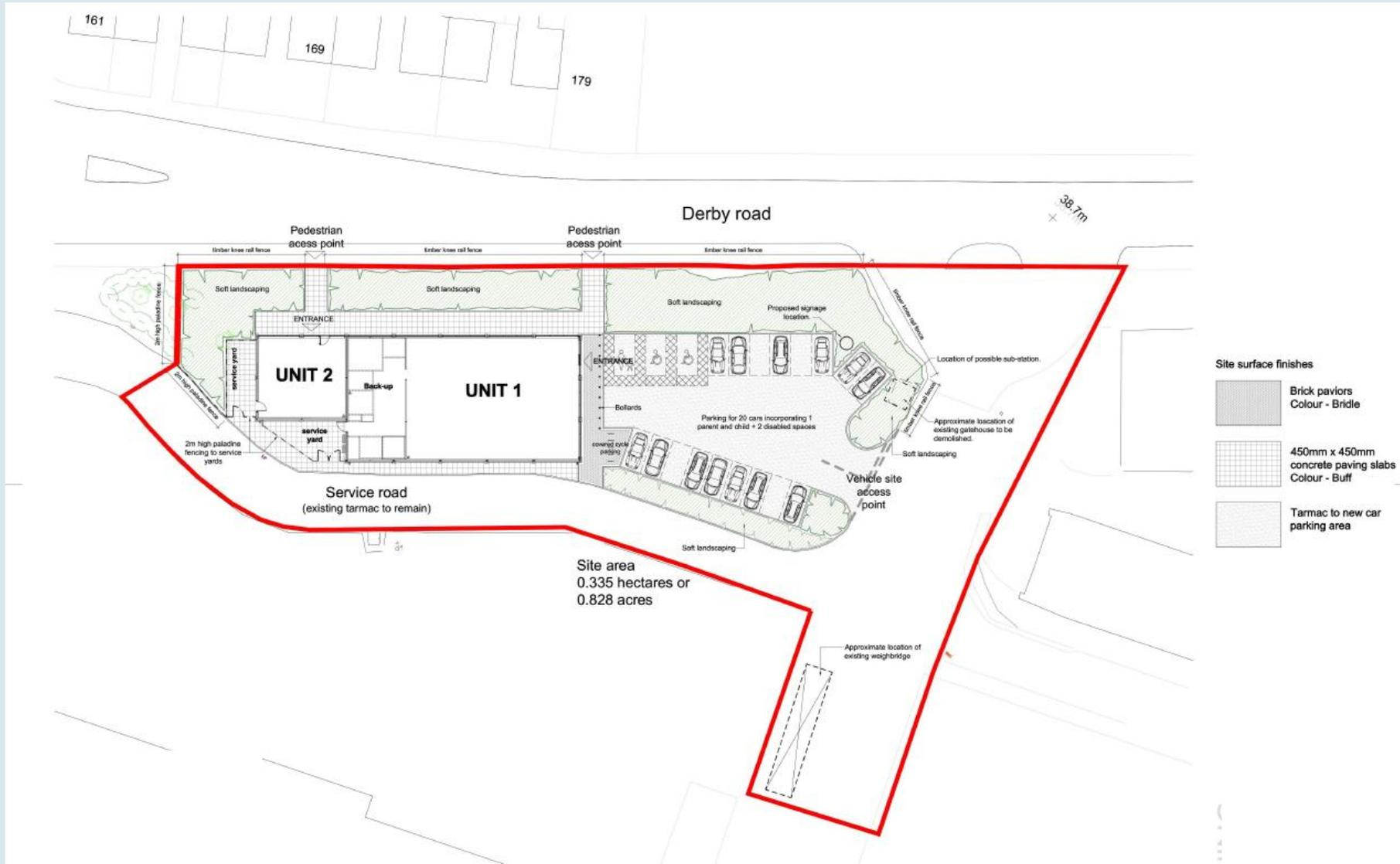
Application Number: 12/00513/OUT

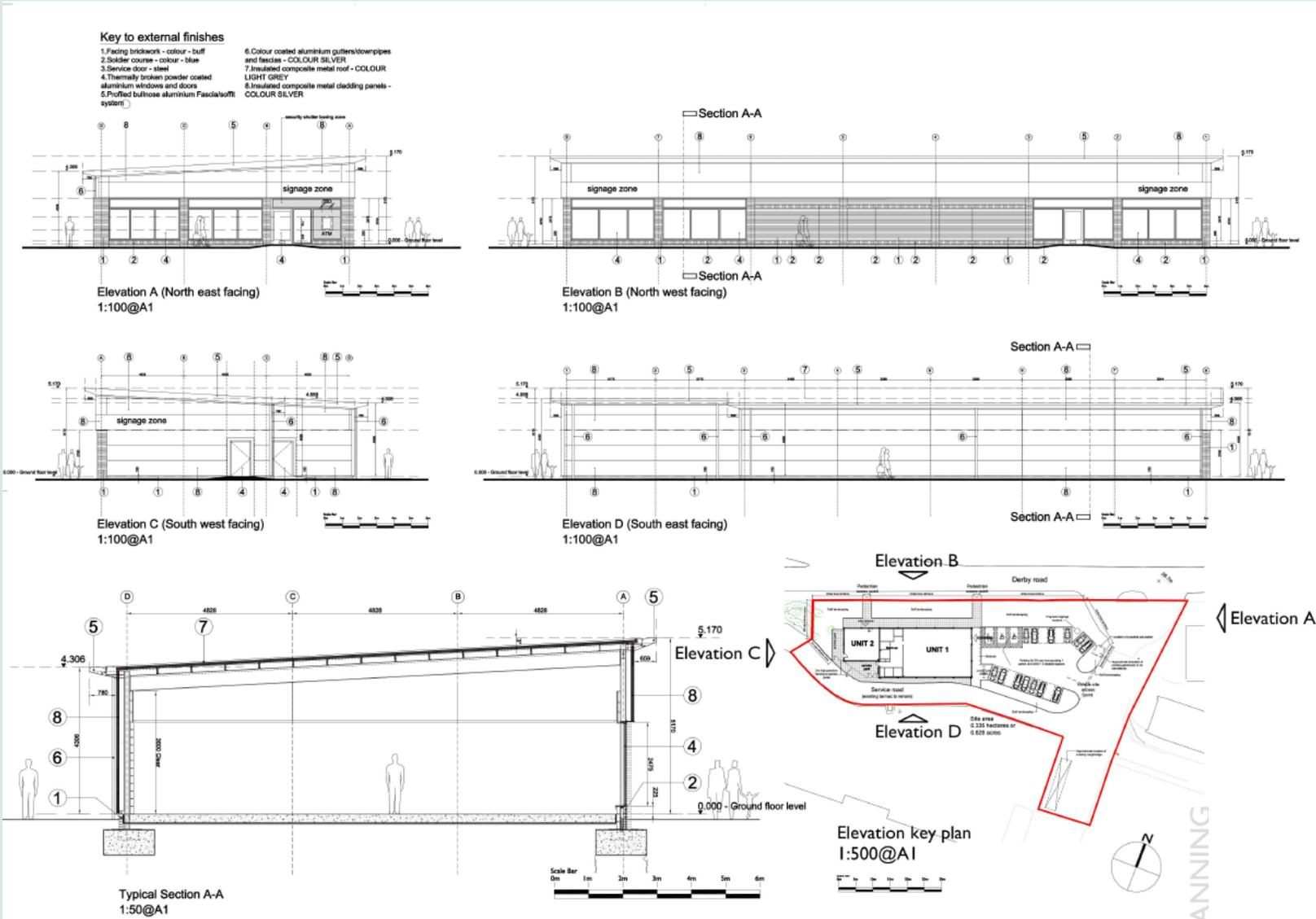
Plan 2C:Aerial Photograph





© Crown copyright and database rights 2013 Ordnance Survey 100016552



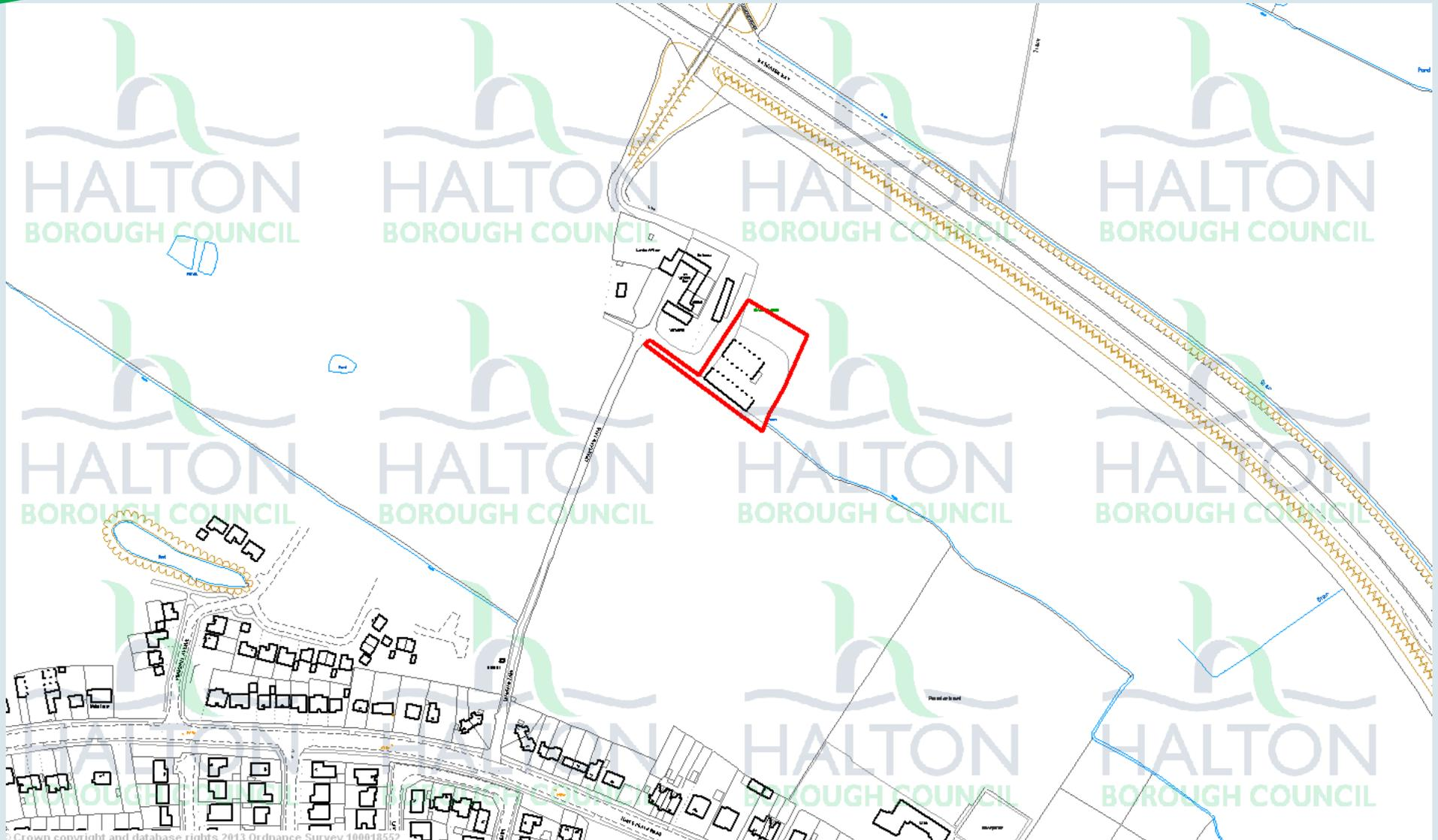




© Crown copyright and database rights 2013 Ordnance Survey 100018552

Application Number: I2/00517/FUL

Plan 3D:Aerial Photograph



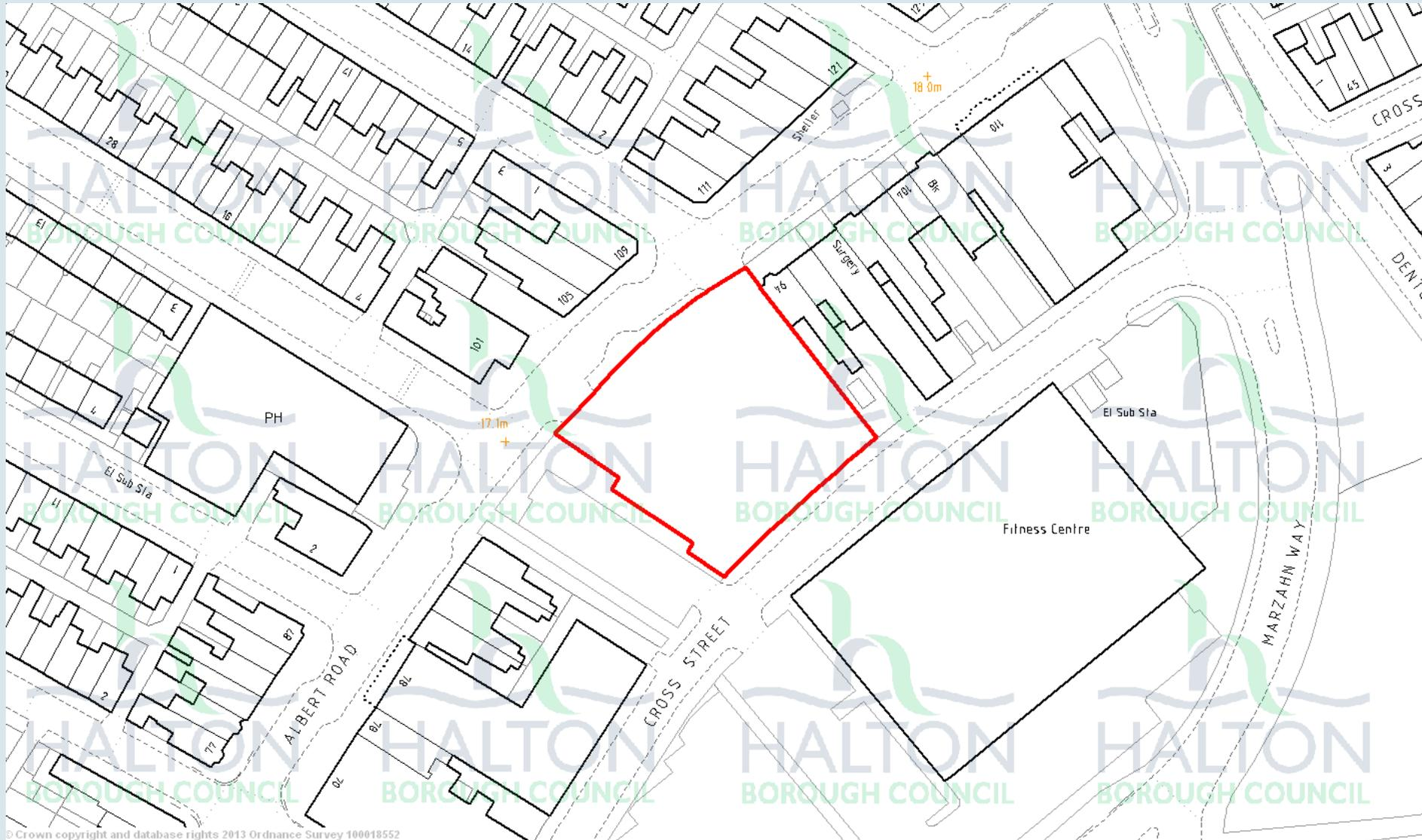






© Crown copyright and database rights 2013 Ordnance Survey 100018552





© Crown copyright and database rights 2013 Ordnance Survey 100018552



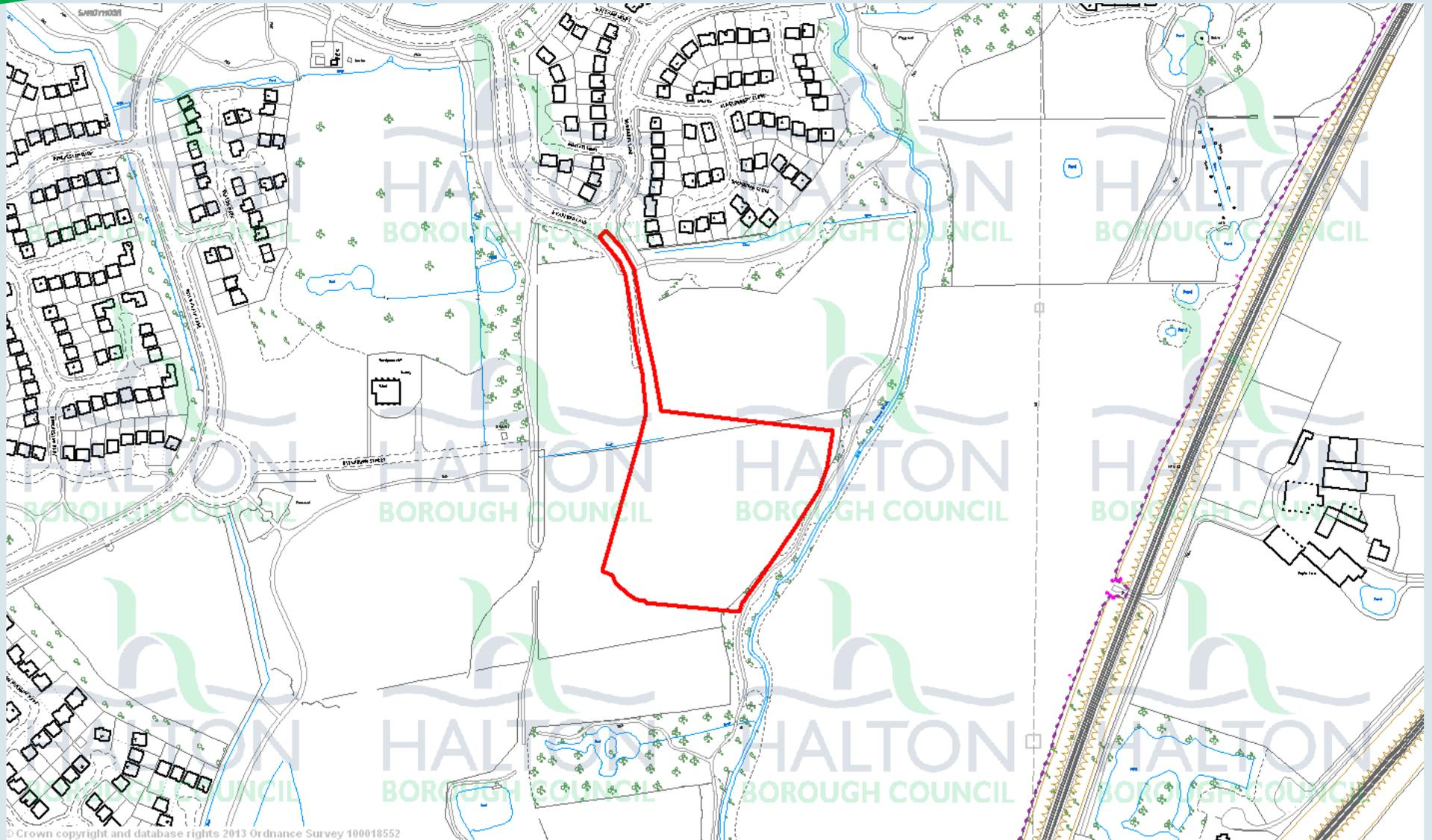




© Crown copyright and database rights 2013 Ordnance Survey 100018552

Application Number: I3/00174/FUL

Plan 5D:Aerial Photograph



© Crown copyright and database rights 2013 Ordnance Survey 100018552







© Crown copyright and database rights 2013 Ordnance Survey 100018552

Application Number: I3/00190/FUL

Plan 6D:Aerial Photograph